

# India Meteorological Department (Ministry of Earth Sciences)

#### HOURLY UPDATE ON VERY SEVERE CYCLONIC STORM 'YAAS'

#### **BULLETIN NO. 15**

DATE: 26-05-2021

TIME OF ISSUE: 1100 HRS IST

DATE/TIME (IST) OF	BASED ON 26-05-2021 (1030 HRS IST)				
OBSERVATION					
LOCATION LATITUDE/LONGITUDE	THE VERY SEVERE CYCLONIC STORM 'YAAS' (PRONOUNCED AS 'YASS') LAY CENTRED AT 1030 HRS IST OF THE 26 <sup>TH</sup> MAY, 2021 OVER NORTHWEST BAY OF BENGAL NEAR LATITUDE 21.3°N AND LONGITUDE 86.95°E, ABOUT 25 KM SOUTH OF BALASORE.				
CURRENT INTENSITY NEAR CENTRE	130-140 KMPH GUSTING TO 155 KMPH				
PAST MOVEMENT	MOVED NORTH-NORTHWESTWARDS WITH A SPEED OF ABOUT 14 KMPH DURING PAST 06 HOURS.				
FORECAST MOVEMENT AND INTENSITY	LATEST OBSERVATIONS INDICATE THAT THE SYSTEM IS NOW CROSSING COAST TO THE SOUTH OF BALASORE. THE LANDFALL PROCESS WILL TAKE ABOUT 2 HOURS TO COMPLETE. THE SYSTEM WOULD CROSS NORTH ODISHA- WEST BENGAL COASTS TO THE SOUTH OF BALASORE WITHIN NEXT 02 HOURS AS A VERY SEVERE CYCLONIC STORM WITH WIND SPEED OF 130-140 KMPH GUSTING TO 155 KMPH.				
FORECAST RAINFALL	<b>ODISHA</b> : LIGHT TO MODERATE RAINFALL AT MOST PLACES WITH HEAVY TO VERY HEAVY RAINS AT A FEW PLACES WITH <b>EXTREMELY HEAVY FALLS</b> AT ISOLATED PLACES IN JAGATSINGHPUR, KENDRAPARA, JAJPUR, BHADRAK, BALASORE, MAYURBHANJ, CUTTACK, DHENKANAL, KEONJHARGARH AND HEAVY FALLS AT ISOLATED PLACES IN PURI, KHURDA, ANGUL, DEOGARH, SUNDERGARH ON 26 <sup>TH</sup> MAY. <b>WEST BENGAL:</b> LIGHT TO MODERATE RAINFALL AT MOST PLACES WITH EXTREMELY HEAVY RAINFALL AT ISOLATED PLACES OVER MEDINIPUR AND HEAVY TO VERY HEAVY RAINFALL AT ISOLATED PLACES OVER JHARGRAM, BANKURA, SOUTH 24 PARGANAS AND HEAVY FALLS AT ISOLATED PLACES OVER PURULIA, NADIA, MURSHIDABAD, EAST BARDHAMAN, HOWRAH, HOOGHLY, KOLKATA, NORTH 24 PARGANAS, HALDIA, DARJEELING, KALIMPONG DISTRICTS ON 26 <sup>TH</sup> MAY JHARKHAND: LIGHT TO MODERATE RAINFALL AT MOST PLACES WITH HEAVY TO VERY HEAVY RAINFALL AT MOST				


	27 <sup>TH</sup> MAY.					
FORECAST WIND SPEED (KMPH) DURING LANDFALL FORECAST STORM SURGE	130-140 KMPH GUSTING TO 155 KMPH ALONG AND OFF BHADRAK AND BALASORE DISTRICTS AND 100-110 KMPH GUSTING TO 120 KMPH ALONG AND OFF KENDRAPARA DISTRICT AT THE TIME OF LANDFALL. WINDSPEED WILL DECREASE GRADUALLY AFTER LANDFALL BECOMING 65-75 KMPH GUSTING TO 85 KMPH BY EVENING. TIDAL WAVES OF HEIGHT 2-3 METERS ABOVE ASTRONOMICAL TIDE ARE LIKELY TO INUNDATE LOW LYING AREAS OF BALASORE, BHADRAK AND ABOUT 2 METERS ABOVE ASTRONOMICAL TIDE ARE LIKELY TO INUNDATE LOW LYING AREAS OF MEDINIPUR, SOUTH 24 PARGANAS, KENDRAPARA & JAGATSINGHPUR DISTRICTS AROUND THE TIME OF LANDFALL.					
REALISED WEATHER	WIND REPORTED AT 1030 HOURS IST OF 26.05.2021 IN KMPH:					
	80-90 KMPH GUSTING TO 100 KMPH IS PREVAILING ALONG AND OFF NORTH ODISHA COAST. 70-80 KMPH GUSTING TO 90 KMPH IS PREVAILING ALONG AND OFF ADJOINING WEST BENGAL COAST. WINDS REPORTED IN KMPH: ODISHA: BALASORE-56, CHANDBALI-46., PARADIP- 30, BHUBANESHWAR-35, PURI-22 AND WEST BENGAL: - DIGHA- 31.					

SAT : INSAT-3D IMG 26-0 IMG\_TIR1\_TEMP 10.8 um 26-0

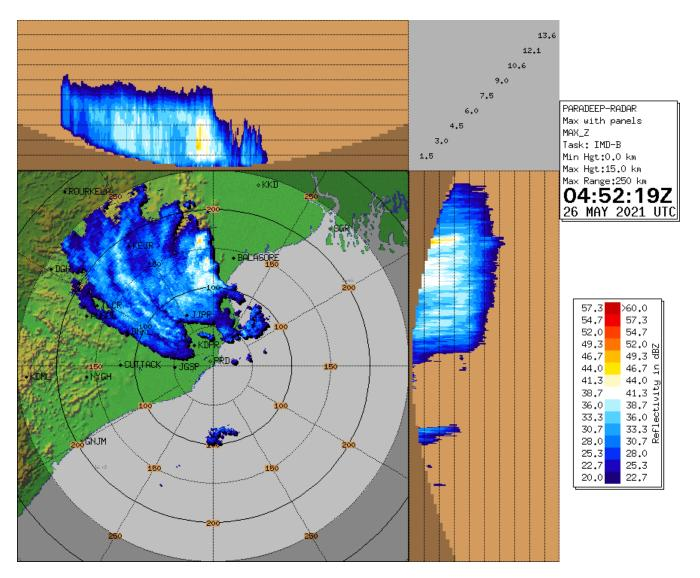
26-05-2021/(0430 to 0457) GMT 26-05-2021/(1000 to 1027) IST



L1C Mercator

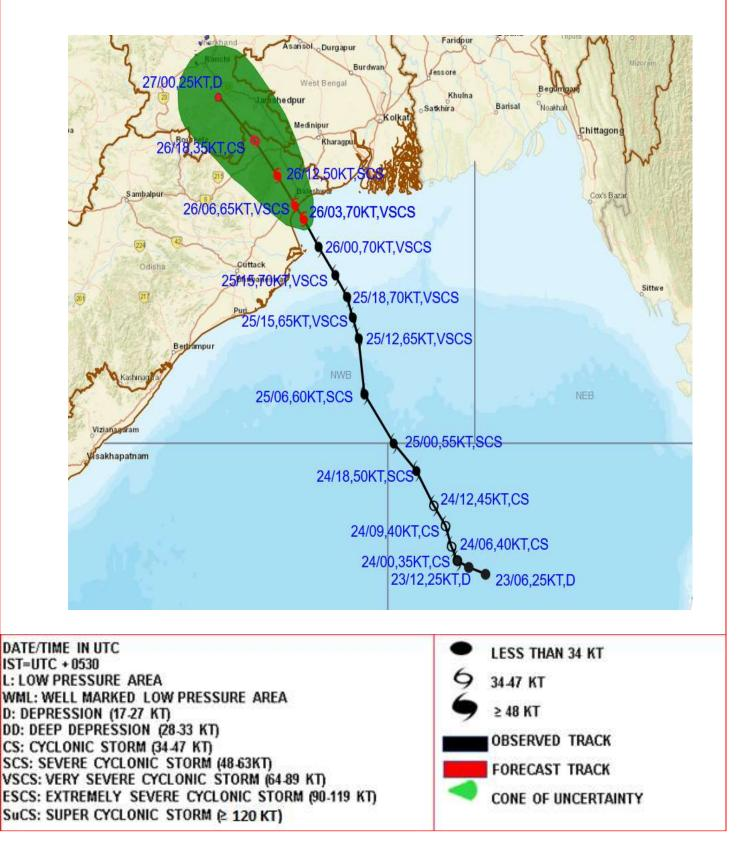


#### LATEST IMAGERY FROM DOPPLER WEATHER RADAR PARADIP

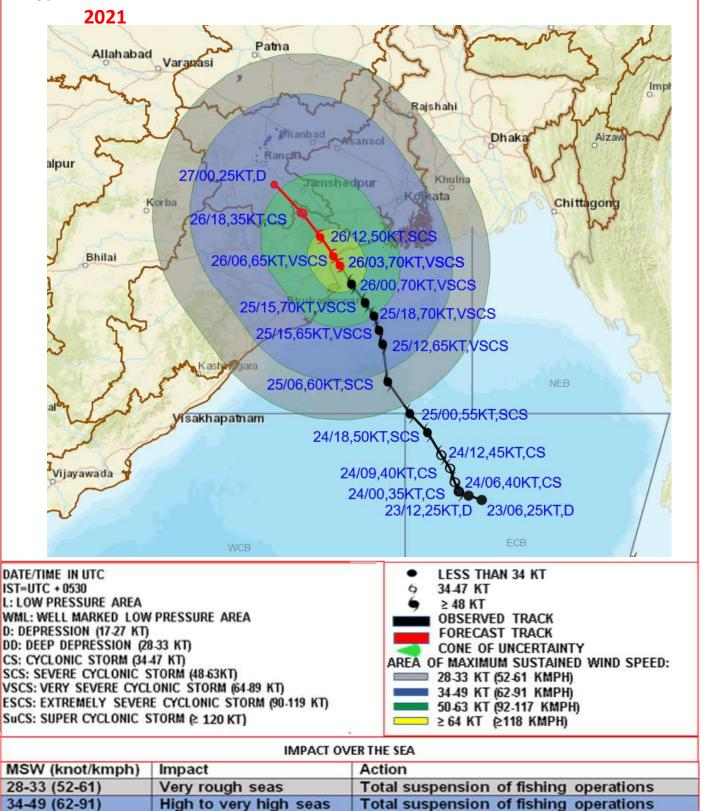




OBSERVED AND FORECAST TRACK ALONGWITH CONE OF UNCERTAINITY OF VERY SEVERE CYCLONIC STORM "YAAS" OVER NORTHWEST BAY OF BENGAL BASED ON 0300 UTC OF 26th MAY, 2021



OBSERVED AND FORECAST TRACK ALONGWITH QUADRANT WIND DISTRIBUTION OF VERY SEVERE CYCLONIC STORM "YAAS" OVER NORTHWEST BAY OF BENGAL BASED ON 0300 UTC OF 26<sup>th</sup> MAY,



Total suspension of fishing operations

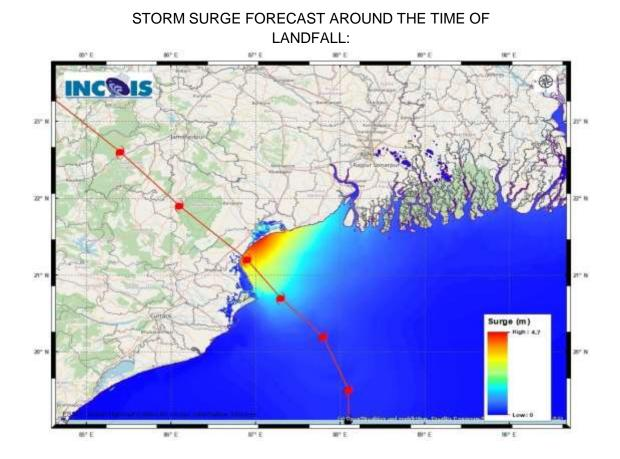
Total suspension of fishing operations

50-63 (92-117)

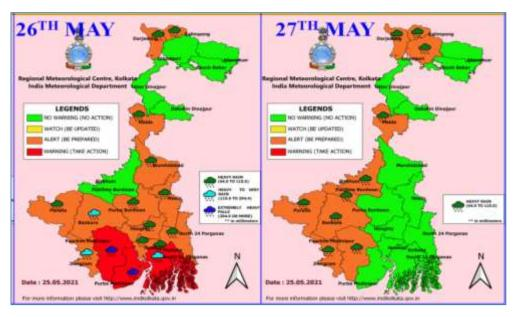
 $\geq 64 (\geq 118)$ 

Very high seas

Phenomenal

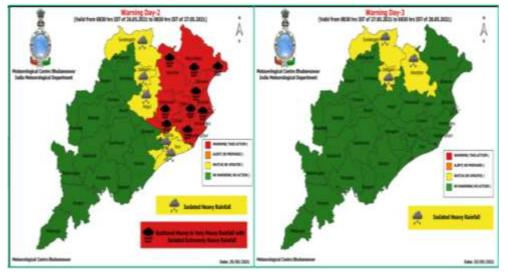


MANDAL/TALUK	DISTRICT	STATE / UNION TERRITO RY	NEAREST PLACEOF HABITATIO N	STORM SURGE (M) *	EXPECTED INUNDATION EXTENT (KM)
BALESHWAR	BALESHWAR	ODISHA	KUMBHIRGARI	2.2-4.7	UPTO 3.53
BHADRAK	BHADRAK	ODISHA	MOHANPUR	1.5-3.9	UPTO 9.00
JAGATSINGHPUR	JAGATSINGHAPUR	ODISHA	MUSADIA	0.3-0.5	UPTO 0.28
KENDRAPARHA	KENDRAPARA	ODISHA	TIKAYAT NAGAR	0.2-1.7	UPTO 5.47
KANTHI	PURBA MEDINIPUR	WEST BENGAL	SAFAR CHATA	0.5-2.9	UPTO 1.50
DIAMOND HARBOUR	SOUTH 24 PARGANAS	WEST BENGAL	CHAKLOKNATH	0.2-1.2	UPTO 0.78
BASIRHAT	NORTH 24 PARGANAS	WEST BENGAL	AMLAMETHI	0.3-1.0	UPTO 0.37
TAMLUK	PURBA MEDINIPUR	WEST BENGAL	JAMITTA	0.3-1.3	UPTO 0.42
ULUBERIYA	HAORA	WEST BENGAL	DENANCHAR ORPHULICHAR	0.3-0.5	UPTO 0.42

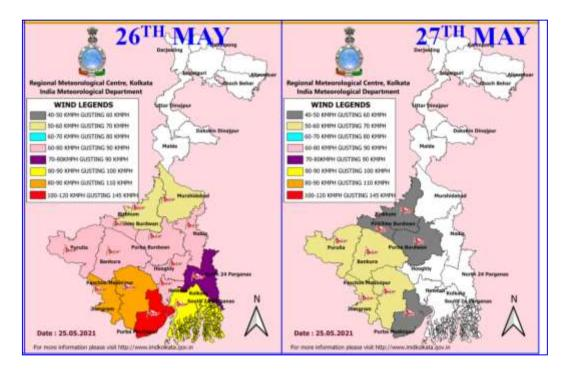


# **RAINFALL WARNING FOR WEST BENGAL**

### **RAINFALL WARNING FOR ODISHA**



#### WIND WARNING FOR WEST BENGAL



# WIND WARNING FOR ODISHA

